

Owner: Falls Hill Holdings Llc
Owner Address: 2400 Boston St 102
Owner City State: BALTIMORE MD
Owner Zip+4: 21224-4780

Company Owner: FALLS HILL HOLDINGS LLC

Owner Carrier Rt: C007

Property Class: Residential Annual Tax: \$944 Record Date: 07/05/17 Sale Amount: \$41,370 Book: 19311 Page: 157 Tax Record Updated: 03/25/22

Geographic Information

County: Baltimore City, MD

High Sch Dist: Baltimore City Public Schools

Tax ID: 0313023590 076

Tax Map: 0013

Tax ID Alt: 13023590 076 Block: 3590 Tax Act Num: 023590 076

City Council Dist: 13

Lot: 076
Sub Section: 02
Sub District: 0

Legal Subdivision: Ward 13

Assessment & Tax Information

Tax Year: 2022 Annual Tax (Est): \$944 Taxable Total Asmt: \$40,000 County Tax (Est): \$45 Taxable Land Asmt: \$40,000

State/County Tax:

Municipal Tax (Est): \$899

Asmt As Of: 2022

Lot Characteristics

Sq Ft: 48,003 Zoning: R-6

\$45

Acres: Zoning Desc: General Residence

District

Building Characteristics

Fireplace Total: Property Class R Code:

Codes & Descriptions

Land Use: R Residential County Legal Desc: 0.089 ACRES

MLS History

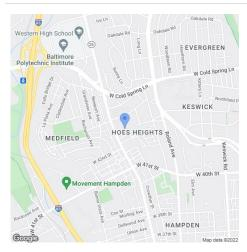
MLS Number	Category	Status	Status Date	Price	
MDBA2016406 1000173211	LAND LAND	Active Closed	10/26/21 12/04/18	\$750,000 \$399,900	
MDBA353154	LAND	Expired	01/21/08	\$760,000	


the county or municipality.

© BRIGHT MLS - All information, regardless of source, should be verified by personal inspection by and/or with the appropriate professional(s). The information is not guaranteed. Measurements are solely for

the purpose of marketing, may not be exact, and should not be relied upon for loan, valuation, or other purposes. Copyright 2022. Created: 03/29/2022 10:05 AM







Property Class: Falls Hill Holdings Llc Residential Owner: 2400 Boston St Ste 102 Owner Address: Annual Tax: \$944 07/07/18 Record Date: Owner City State: Baltimore MD 19311 Owner Zip+4: 21224-4780 Book: 158 Page: No Mail(P):

Owner Carrier Rt: C007 Tax Record Updated: 03/25/22

Geographic Information

County: Baltimore City, MD Lot: 076A
High Sch Dist: Baltimore City Public Schools Sub Section: 02
Tax ID: 0313023590 076A Sub District: 0

Tax Map: 0013 Legal Subdivision: Ward 13

Tax ID Alt: 13023590 076A
Block: 3590

Tax Act Num: 023590 076A City Council Dist: 13

Assessment & Tax Information

Tax Year: 2022 Annual Tax (Est): \$944 Taxable Total Asmt: \$40,000

County Tax (Est): \$45 Taxable Land Asmt: \$40,000 Municipal Tax (Est): \$899 State/County Tax: \$45

Asmt As Of: 2022

Lot Characteristics

Zoning: R-6

Zoning Desc: General Residence

District

Building Characteristics

Fireplace Total: Property Class R
Code:

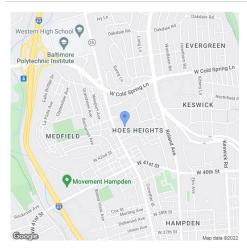
Codes & Descriptions


Land Use: R Residential County Legal Desc: 0.040 ACRES

MLS History

The data on this report is compiled by BRIGHT from various public and private sources. The data on this is not a legal flood determination. Errors may exist in any field on this report, including owner's name, tax amounts, mortgage history, and property characteristics. Verify the accuracy of all data with the county or municipality.







Property Class: Falls Hill Holdings Llc Residential Owner: 2400 Boston St Ste 102 Owner Address: Annual Tax: \$944 07/07/18 Record Date: Owner City State: Baltimore MD 19311 Owner Zip+4: 21224-4780 Book: 158 No Mail(P): Tax Record Updated: Owner Carrier Rt: C007 03/25/22

Geographic Information

076B County: Baltimore City, MD Lot: Baltimore City Public Schools High Sch Dist: Sub Section: 02 Tax ID: 0313023590 076B Sub District: 0 Tax Map: 0013 Legal Subdivision: Ward 13

Tax ID Alt: 13023590 076B

Block: 3590 Tax Act Num: 023590 076B

City Council Dist: 13

Assessment & Tax Information

Tax Year: 2022 Annual Tax (Est): \$944 Taxable Total Asmt: \$40,000

County Tax (Est): \$45 Taxable Land Asmt: \$40,000 Municipal Tax (Est): \$899 State/County Tax: \$45

Asmt As Of: 2022

Lot Characteristics

Zoning: R-6

Zoning Desc: General Residence

District

Building Characteristics

Fireplace Total: Property Class R
Code:

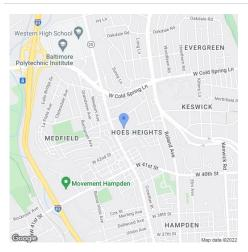
Codes & Descriptions


Land Use: R Residential County Legal Desc: 0.039 ACRES

MLS History

The data on this report is compiled by BRIGHT from various public and private sources. The data on this is not a legal flood determination. Errors may exist in any field on this report, including owner's name, tax amounts, mortgage history, and property characteristics. Verify the accuracy of all data with the county or municipality.







Property Class: Falls Hill Holdings Llc Residential Owner: 2400 Boston St Ste 102 Owner Address: Annual Tax: \$944 07/07/18 Record Date: Owner City State: Baltimore MD 19311 Owner Zip+4: 21224-4780 Book: 158 No Mail(P):

No Mail(P): No Page. 138
Owner Carrier Rt: C007 Tax Record Updated: 03/25/22

Geographic Information

County:Baltimore City, MDLot:076CHigh Sch Dist:Baltimore City Public SchoolsSub Section:02Tax ID:0313023590 076CSub District:0

Tax Map: 0013 Legal Subdivision: Ward 13

Tax ID Alt: 13023590 076C Block: 3590 Tax Act Num: 023590 076C

City Council Dist: 13

Assessment & Tax Information

Tax Year: 2022 Annual Tax (Est): \$944 Taxable Total Asmt: \$40,000

County Tax (Est): \$45 Taxable Land Asmt: \$40,000 Municipal Tax (Est): \$899 State/County Tax: \$45

Asmt As Of: 2022

Lot Characteristics

Zoning: R-6

Zoning Desc: General Residence

District

Building Characteristics

Fireplace Total: Property Class R
Code:

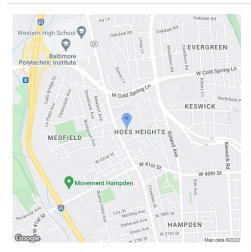
Codes & Descriptions


Land Use: R Residential County Legal Desc: 0.037 ACRES

MLS History

The data on this report is compiled by BRIGHT from various public and private sources. The data on this is not a legal flood determination. Errors may exist in any field on this report, including owner's name, tax amounts, mortgage history, and property characteristics. Verify the accuracy of all data with the county or municipality.







Falls Hill Holdings Llc Property Class: Residential Owner: Owner Address: 2400 Boston St Ste 102 Annual Tax: \$944 07/07/18 Record Date: Owner City State: Baltimore MD 19311 Owner Zip+4: 21224-4780 Book: 158 Page: No Mail(P): Tax Record Updated: Owner Carrier Rt: C007 03/25/22

Geographic Information

076D County: Baltimore City, MD Lot: Baltimore City Public Schools High Sch Dist: Sub Section: 02 Tax ID: 0313023590 076D Sub District: 0 Tax Map: 0013 Legal Subdivision: Ward 13

Tax ID Alt: 13023590 076D

Block: 3590 076D

Tax Act Num: 023590 076D

City Council Dist: 13

Assessment & Tax Information

Tax Year: 2022 Annual Tax (Est): \$944 Taxable Total Asmt: \$40,000

County Tax (Est): \$45 Taxable Land Asmt: \$40,000 Municipal Tax (Est): \$899 State/County Tax: \$45 Asmt As Of: 2022

Lot Characteristics

Zoning: R-6

Zoning Desc: General Residence

District

Building Characteristics

Fireplace Total: Property Class R
Code:

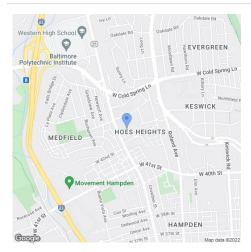
Codes & Descriptions

Land Use: R Residential County Legal Desc: 0.036 ACRES

MLS History

The data on this report is compiled by BRIGHT from various public and private sources. The data on this is not a legal flood determination. Errors may exist in any field on this report, including owner's name, tax amounts, mortgage history, and property characteristics. Verify the accuracy of all data with the county or municipality.







Falls Hill Holdings Llc Property Class: Residential Owner: Owner Address: 2400 Boston St Ste 102 Annual Tax: \$944 07/07/18 Record Date: Owner City State: Baltimore MD 19311 Owner Zip+4: 21224-4780 Book: 158 No Mail(P): Tax Record Updated: Owner Carrier Rt: C007 03/25/22

Geographic Information

076E County: Baltimore City, MD Lot: Baltimore City Public Schools High Sch Dist: Sub Section: 02 Tax ID: 0313023590 076E Sub District: 0 Tax Map: 0013 Legal Subdivision: Ward 13

Tax ID Alt: 13023590 076E

Block: 3590 Tax Act Num: 023590 076E

City Council Dist: 13

Assessment & Tax Information

Tax Year: 2022 Annual Tax (Est): \$944 Taxable Total Asmt: \$40,000

County Tax (Est): \$45 Taxable Land Asmt: \$40,000 Municipal Tax (Est): \$899 State/County Tax: \$45

Asmt As Of: 2022

Lot Characteristics

Zoning: R-6

Zoning Desc: General Residence

District

Building Characteristics

Fireplace Total: Property Class R Code:

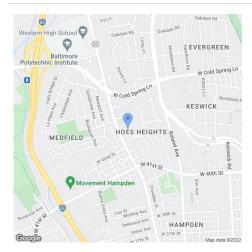
Codes & Descriptions


Land Use: R Residential County Legal Desc: 0.034 ACRES

MLS History

The data on this report is compiled by BRIGHT from various public and private sources. The data on this is not a legal flood determination. Errors may exist in any field on this report, including owner's name, tax amounts, mortgage history, and property characteristics. Verify the accuracy of all data with the county or municipality.







Falls Hill Holdings Llc Property Class: Residential Owner: Owner Address: 2400 Boston St Ste 102 Annual Tax: \$944 07/07/18 Record Date: Owner City State: Baltimore MD 19311 Owner Zip+4: 21224-4780 Book: 158 Page: No Mail(P): Tax Record Updated: Owner Carrier Rt: C007 03/25/22

Geographic Information

County:Baltimore City, MDLot:076FHigh Sch Dist:Baltimore City Public SchoolsSub Section:02Tax ID:0313023590 076FSub District:0Tax Map:0013Legal Subdivision:Ward 13

Tax Map: 0013 Tax ID Alt: 13023590 076F

Block: 3590 Tax Act Num: 023590 076F

City Council Dist: 13

Assessment & Tax Information

Tax Year: 2022 Annual Tax (Est): \$944 Taxable Total Asmt: \$40,000

County Tax (Est): \$45 Taxable Land Asmt: \$40,000 Municipal Tax (Est): \$899 State/County Tax: \$45

Asmt As Of: 2022

Lot Characteristics

Zoning: R-6

Zoning Desc: General Residence

District

Building Characteristics

Fireplace Total: Property Class R
Code:

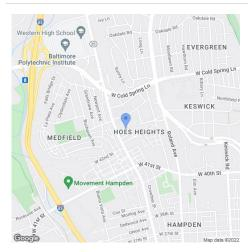
Codes & Descriptions


Land Use: R Residential County Legal Desc: 0.052 ACRES

MLS History

The data on this report is compiled by BRIGHT from various public and private sources. The data on this is not a legal flood determination. Errors may exist in any field on this report, including owner's name, tax amounts, mortgage history, and property characteristics. Verify the accuracy of all data with the county or municipality.







Falls Hill Holdings Llc Property Class: Residential Owner: Owner Address: 2400 Boston St Ste 102 Annual Tax: \$944 07/07/18 Record Date: Owner City State: Baltimore MD 19311 Owner Zip+4: 21224-4780 Book: 158 No Mail(P): Tax Record Updated: Owner Carrier Rt: C007 03/25/22

Geographic Information

076G County: Baltimore City, MD Lot: Baltimore City Public Schools High Sch Dist: Sub Section: 02 Tax ID: 0313023590 076G Sub District: 0 Tax Map: 0013 Legal Subdivision: Ward 13

Tax ID Alt: 13023590 076G

Block: 3590 Tax Act Num: 023590 076G

City Council Dist: 13

Assessment & Tax Information

Tax Year: 2022 Annual Tax (Est): \$944 Taxable Total Asmt: \$40,000

County Tax (Est): \$45 Taxable Land Asmt: \$40,000 Municipal Tax (Est): \$899 State/County Tax: \$45

Asmt As Of: 2022

Lot Characteristics

Zoning: R-6

Zoning Desc: General Residence

District

Building Characteristics

Fireplace Total: Property Class R Code:

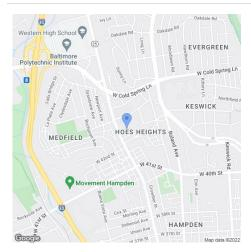
Codes & Descriptions


Land Use: R Residential County Legal Desc: 0.043 ACRES

MLS History

The data on this report is compiled by BRIGHT from various public and private sources. The data on this is not a legal flood determination. Errors may exist in any field on this report, including owner's name, tax amounts, mortgage history, and property characteristics. Verify the accuracy of all data with the county or municipality.







Falls Hill Holdings Llc Property Class: Residential Owner: 2400 Boston St Ste 102 Owner Address: Annual Tax: \$944 07/07/18 Record Date: Owner City State: Baltimore MD 19311 Owner Zip+4: 21224-4780 Book: 158 Page: No Mail(P):

No Mail(P): No Page. 138
Owner Carrier Rt: C007 Tax Record Updated: 03/25/22

Geographic Information

County: Baltimore City, MD Lot: 076H High Sch Dist: Baltimore City Public Schools Sub Section: 02 Tax ID: 0313023590 076H Sub District: 0

Tax Map: 0013 Legal Subdivision: Ward 13

Tax ID Alt: 13023590 076H
Block: 3590

Tax Act Num: 023590 076H City Council Dist: 13

Assessment & Tax Information

Tax Year: 2022 Annual Tax (Est): \$944 Taxable Total Asmt: \$40,000

County Tax (Est): \$45 Taxable Land Asmt: \$40,000 Municipal Tax (Est): \$899 State/County Tax: \$45

Asmt As Of: 2022

Lot Characteristics

Zoning: R-6

Zoning Desc: General Residence

District

Building Characteristics

Fireplace Total: Property Class R
Code:

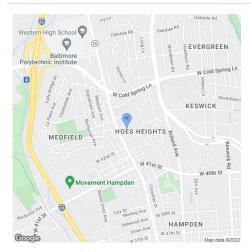
Codes & Descriptions


Land Use: R Residential County Legal Desc: 0.033 ACRES

MLS History

The data on this report is compiled by BRIGHT from various public and private sources. The data on this is not a legal flood determination. Errors may exist in any field on this report, including owner's name, tax amounts, mortgage history, and property characteristics. Verify the accuracy of all data with the county or municipality.







Property Class: Falls Hill Holdings Llc Residential Owner: 2400 Boston St Ste 102 Owner Address: Annual Tax: \$944 07/07/18 Record Date: Owner City State: Baltimore MD 19311 Owner Zip+4: 21224-4780 Book: 158 No Mail(P): Tax Record Updated: Owner Carrier Rt: C007 03/25/22

Geographic Information

076I County: Baltimore City, MD Lot: Baltimore City Public Schools High Sch Dist: Sub Section: 02 Tax ID: 0313023590 076I Sub District: 0 Tax Map: 0013 Legal Subdivision: Ward 13

Tax ID Alt: 13023590 076I
Block: 3590

Block: 3590 Tax Act Num: 023590 076I

City Council Dist: 13

Assessment & Tax Information

Tax Year: 2022 Annual Tax (Est): \$944 Taxable Total Asmt: \$40,000

County Tax (Est): \$45 Taxable Land Asmt: \$40,000 Municipal Tax (Est): \$899 State/County Tax: \$45

Asmt As Of: 2022

Lot Characteristics

Zoning: R-6

Zoning Desc: General Residence

District

Building Characteristics

Fireplace Total: Property Class R Code:

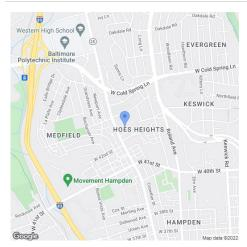
Codes & Descriptions

Land Use: R Residential County Legal Desc: 0.033 ACRES

MLS History

The data on this report is compiled by BRIGHT from various public and private sources. The data on this is not a legal flood determination. Errors may exist in any field on this report, including owner's name, tax amounts, mortgage history, and property characteristics. Verify the accuracy of all data with the county or municipality.







Property Class: Falls Hill Holdings Llc Residential Owner: 2400 Boston St Ste 102 Owner Address: Annual Tax: \$944 07/07/18 Record Date: Owner City State: Baltimore MD 19311 Owner Zip+4: 21224-4780 Book: 158 No Mail(P): Tax Record Updated: Owner Carrier Rt: C007 03/25/22

Geographic Information

076J County: Baltimore City, MD Lot: Baltimore City Public Schools High Sch Dist: Sub Section: 02 Tax ID: 0313023590 076J Sub District: 0 Tax Map: 0013 Legal Subdivision: Ward 13

Tax ID Alt: 13023590 076J Block: 3590

Tax Act Num: 023590 076J

City Council Dist:

Assessment & Tax Information

2022 Annual Tax (Est): \$944 Taxable Total Asmt: \$40,000 Tax Year:

County Tax (Est): \$45 Taxable Land Asmt: \$40,000 Municipal Tax (Est): \$899 State/County Tax: \$45

Asmt As Of: 2022

Lot Characteristics

Zoning: R-6

General Residence Zoning Desc:

District

Building Characteristics

Property Class R Fireplace Total: Code:

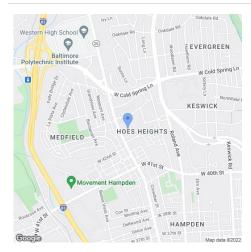
Codes & Descriptions


Land Use: R Residential County Legal Desc: 0.033 ACRES

MLS History

The data on this report is compiled by BRIGHT from various public and private sources. The data on this is not a legal flood determination. Errors may exist in any field on this report, including owner's name, tax amounts, mortgage history, and property characteristics. Verify the accuracy of all data with the county or municipality.







Property Class: Falls Hill Holdings Llc Residential Owner: 2400 Boston St Ste 102 Owner Address: Annual Tax: \$944 07/07/18 Record Date: Owner City State: Baltimore MD 19311 Owner Zip+4: 21224-4780 Book: 158 No Mail(P): Tax Record Updated: Owner Carrier Rt: C007 03/25/22

Geographic Information

076K County: Baltimore City, MD Lot: Baltimore City Public Schools High Sch Dist: Sub Section: 02 Tax ID: 0313023590 076K Sub District: 0 Tax Map: 0013 Legal Subdivision: Ward 13

Tax ID Alt: 13023590 076K

Block: 3590 Tax Act Num: 023590 076K

City Council Dist: 13

Assessment & Tax Information

Tax Year: 2022 Annual Tax (Est): \$944 Taxable Total Asmt: \$40,000

County Tax (Est): \$45 Taxable Land Asmt: \$40,000 Municipal Tax (Est): \$899 State/County Tax: \$45

Asmt As Of: 2022

Lot Characteristics

Zoning: R-6

Zoning Desc: General Residence

District

Building Characteristics

Fireplace Total: Property Class R
Code:

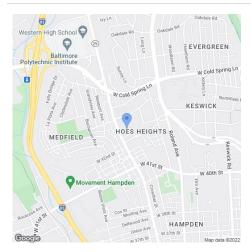
Codes & Descriptions

Land Use: R Residential County Legal Desc: 0.033 ACRES

MLS History

The data on this report is compiled by BRIGHT from various public and private sources. The data on this is not a legal flood determination. Errors may exist in any field on this report, including owner's name, tax amounts, mortgage history, and property characteristics. Verify the accuracy of all data with the county or municipality.







Property Class: Falls Hill Holdings Llc Residential Owner: 2400 Boston St Ste 102 Owner Address: Annual Tax: \$944 07/07/18 Record Date: Owner City State: Baltimore MD 19311 Owner Zip+4: 21224-4780 Book: 158 No Mail(P): Tax Record Updated: Owner Carrier Rt: C007 03/25/22

Geographic Information

076L County: Baltimore City, MD Lot: Baltimore City Public Schools High Sch Dist: Sub Section: 02 Tax ID: 0313023590 076L Sub District: 0 Tax Map: 0013 Legal Subdivision: Ward 13

Tax ID Alt: 13023590 076L

Block: 3590 Tax Act Num: 023590 076L

City Council Dist: 13

Assessment & Tax Information

Tax Year: 2022 Annual Tax (Est): \$944 Taxable Total Asmt: \$40,000

County Tax (Est): \$45 Taxable Land Asmt: \$40,000 Municipal Tax (Est): \$899 State/County Tax: \$45 Asmt As Of: 2022

Lot Characteristics

Zoning: R-6

Zoning Desc: General Residence

District

Building Characteristics

Fireplace Total: Property Class R Code:

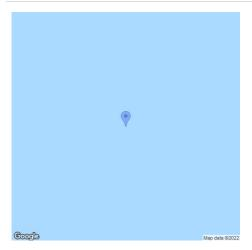
Codes & Descriptions


Land Use: R Residential County Legal Desc: 0.033 ACRES

MLS History

The data on this report is compiled by BRIGHT from various public and private sources. The data on this is not a legal flood determination. Errors may exist in any field on this report, including owner's name, tax amounts, mortgage history, and property characteristics. Verify the accuracy of all data with the county or municipality.







Falls Hill Holdings Llc Property Class: Residential Owner: 2400 Boston St Ste 102 Annual Tax: Owner Address: \$944 07/07/18 Record Date: Owner City State: Baltimore MD 19311 Owner Zip+4: 21224-4780 Book: 158 No Mail(P): Tax Record Updated: Owner Carrier Rt: 03/25/22 C007

Geographic Information

Baltimore City, MD 076M County: Lot: Baltimore City Public Schools High Sch Dist: Sub Section: 02 Tax ID: 0313023590 076M Sub District: 0 Tax Map: 0013 Legal Subdivision: Ward 13

Tax ID Alt: 13023590 076M Block: 3590

Tax Act Num: 023590 076M

City Council Dist: 13

Assessment & Tax Information

Tax Year: 2022 Annual Tax (Est): \$944 Taxable Total Asmt: \$40,000 County Tax (Est): \$45 Taxable Land Asmt: \$40,000

\$45

State/County Tax:

Municipal Tax (Est): \$899 Asmt As Of: 2022

Lot Characteristics

Zoning: R-6

Zoning Desc: General Residence

District

Building Characteristics

Fireplace Total: Property Class R
Code:


Codes & Descriptions


Land Use: R Residential County Legal Desc: 0.034 ACRES

MLS History

The data on this report is compiled by BRIGHT from various public and private sources. The data on this is not a legal flood determination. Errors may exist in any field on this report, including owner's name, tax amounts, mortgage history, and property characteristics. Verify the accuracy of all data with the county or municipality.







Falls Hill Holdings Llc Property Class: Residential Owner: 2400 Boston St Ste 102 Annual Tax: Owner Address: \$944 07/07/18 Record Date: Owner City State: Baltimore MD 19311 Owner Zip+4: 21224-4780 Book: 158 No Mail(P): Tax Record Updated: Owner Carrier Rt: 03/25/22 C007

Geographic Information

Baltimore City, MD 076N County: Lot: Baltimore City Public Schools High Sch Dist: Sub Section: 02 Tax ID: 0313023590 076N Sub District: 0 Tax Map: 0013 Legal Subdivision: Ward 13

Tax ID Alt: 13023590 076N

Block: 3590 Tax Act Num: 023590 076N

City Council Dist:

Assessment & Tax Information

Tax Year: 2022 Annual Tax (Est): \$944 Taxable Total Asmt: \$40,000 County Tax (Est): \$45 Taxable Land Asmt: \$40,000

\$45

State/County Tax:

Municipal Tax (Est): \$899

Asmt As Of: 2022

Lot Characteristics

Zoning: R-6

General Residence Zoning Desc:

District

Building Characteristics

Property Class R Fireplace Total: Code:

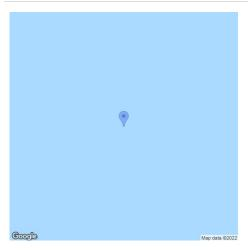
Codes & Descriptions

Land Use: R Residential County Legal Desc: 0.035 ACRES

MLS History

The data on this report is compiled by BRIGHT from various public and private sources. The data on this is not a legal flood determination. Errors may exist in any field on this report, including owner's name, tax amounts, mortgage history, and property characteristics. Verify the accuracy of all data with the county or municipality.







Falls Hill Holdings Llc Property Class: Residential Owner: 2400 Boston St Ste 102 Annual Tax: Owner Address: \$944 07/07/18 Record Date: Owner City State: Baltimore MD 19311 Owner Zip+4: 21224-4780 Book: 158 No Mail(P): Tax Record Updated: Owner Carrier Rt: 03/25/22 C007

Geographic Information

Baltimore City, MD 0760 County: Lot: Baltimore City Public Schools High Sch Dist: Sub Section: 02 Tax ID: 0313023590 0760 Sub District: 0 Tax Map: 0013 Legal Subdivision: Ward 13

Tax ID Alt: 13023590 0760

Block: 3590 Tax Act Num: 023590 0760

City Council Dist: 13

Assessment & Tax Information

Tax Year: 2022 Annual Tax (Est): \$944 Taxable Total Asmt: \$40,000 County Tax (Est): \$45 Taxable Land Asmt: \$40,000

\$45

State/County Tax:

Municipal Tax (Est): \$899

Asmt As Of: 2022

Lot Characteristics

Zoning: R-6

Zoning Desc: General Residence

District

Building Characteristics

Fireplace Total: Property Class R Code:

Codes & Descriptions


Land Use: R Residential County Legal Desc: 0.073 ACRES

MLS History

The data on this report is compiled by BRIGHT from various public and private sources. The data on this is not a legal flood determination. Errors may exist in any field on this report, including owner's name, tax amounts, mortgage history, and property characteristics. Verify the accuracy of all data with the county or municipality.







Falls Hill Holdings Llc Property Class: Residential Owner: 2400 Boston St Ste 102 Annual Tax: Owner Address: \$17 07/07/18 Record Date: Owner City State: Baltimore MD 19311 Owner Zip+4: 21224-4780 Book: 158 No Mail(P): Tax Record Updated: Owner Carrier Rt: 03/25/22 C007

Geographic Information

Baltimore City, MD 076Q County: Lot: Baltimore City Public Schools High Sch Dist: Sub Section: 02 Tax ID: 0313023590 076Q Sub District: 0 Tax Map: 0013 Legal Subdivision: Ward 13

Tax ID Alt: 13023590 076Q

Block: 3590 Tax Act Num: 023590 076Q

City Council Dist: 13

Assessment & Tax Information

Tax Year: 2022 Annual Tax (Est): \$17 Taxable Total Asmt: \$700

County Tax (Est): \$1 Taxable Land Asmt: \$700 Municipal Tax (Est): \$16 State/County Tax: \$1

Asmt As Of: 2022

Lot Characteristics

Zoning: R-6

Zoning Desc: General Residence

District

Building Characteristics

Fireplace Total: Property Class R
Code:

Codes & Descriptions

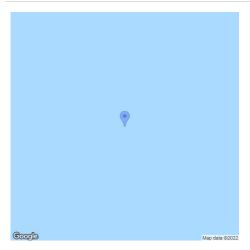
Land Use: R Residential

County Legal Desc: 0.125 ACRES HOA AREA #1 AT N INTERSECTION OF FALLS

MLS History

The data on this report is compiled by BRIGHT from various public and private sources. The data on this is not a legal flood determination. Errors may exist in any field on this report, including owner's name, tax amounts, mortgage history, and property characteristics. Verify the accuracy of all data with the county or municipality.







Falls Hill Holdings Llc Property Class: Residential Owner:

2400 Boston St Ste 102 Annual Tax: \$5 Owner Address: 07/07/18 Record Date: Owner City State: Baltimore MD Owner Zip+4: 21224-4780 Book: 19311 158 No Mail(P): No

Tax Record Updated: 03/25/22 Owner Carrier Rt: C007

Geographic Information

Baltimore City, MD 076R County: Lot:

Baltimore City Public Schools High Sch Dist: Sub Section: 02 Tax ID: 0313023590 076R Sub District: 0 Ward 13

Tax Map: 0013 Legal Subdivision:

Tax ID Alt: 13023590 076R Block: 3590

Tax Act Num: 023590 076R City Council Dist:

Assessment & Tax Information

Annual Tax (Est): Tax Year: 2022 \$5 Taxable Total Asmt: \$200

Municipal Tax (Est): Taxable Land Asmt: \$200 \$4 Asmt As Of: 2022 State/County Tax: \$0

Lot Characteristics

Zoning: R-6

Zoning Desc: General Residence

District

Building Characteristics

Fireplace Total: **Property Class** R

Code:

Codes & Descriptions

Land Use: R Residential


County Legal Desc: 0.059 ACRES HOA AREA #2 AT 120FT SE OF SEC ROLAND

MLS History

The data on this report is compiled by BRIGHT from various public and private sources. The data on this is not a legal flood determination. Errors may exist in any field on this report, including owner's name, tax amounts, mortgage history, and property characteristics. Verify the accuracy of all data with the county or municipality.







Falls Hill Holdings Llc Property Class: Residential Owner: 2400 Boston St Ste 102 Owner Address: Annual Tax: \$19 07/07/18 Record Date: Owner City State: Baltimore MD 19311 Owner Zip+4: 21224-4780 Book: 158 No Mail(P): Tax Record Updated: Owner Carrier Rt: 03/25/22 C007

Geographic Information

Baltimore City, MD 076P County: Lot: Baltimore City Public Schools High Sch Dist: Sub Section: 02 Tax ID: 0313023590 076P Sub District: 0 Tax Map: 0013 Legal Subdivision: Ward 13

Tax ID Alt: 13023590 076P

Block: 3590 Tax Act Num: 023590 076P

City Council Dist: 13

Assessment & Tax Information

Tax Year: 2022 Annual Tax (Est): \$19 Taxable Total Asmt: \$800

County Tax (Est): \$1 Taxable Land Asmt: \$800 Municipal Tax (Est): \$18 State/County Tax: \$1

Asmt As Of: 2022

Lot Characteristics

Zoning: R-6

Zoning Desc: General Residence

District

Building Characteristics

Fireplace Total: Property Class R Code:

Codes & Descriptions

Land Use: R Residential

County Legal Desc: 0.239 ACRES FALLS HILL DR AT 233FT E OF NEC OF FALLS

MLS History

The data on this report is compiled by BRIGHT from various public and private sources. The data on this is not a legal flood determination. Errors may exist in any field on this report, including owner's name, tax amounts, mortgage history, and property characteristics. Verify the accuracy of all data with the county or municipality.

